

# **MetroPlan FY 2025 – 2029**

# Transportation Improvement Program DRAFT for PUBLIC COMMENT: March 12, 2024 to April 15, 2024

Comments may be sent to David Wessel, MetroPlan Planning Manager at <a href="David.wessel@metroplanflg.org">David.wessel@metroplanflg.org</a>

NOTES: Table columns in Gray indicate federal funds that are received and obligated for expenditure. Table items in yellow are items requiring additional clarification from MetroPlan or the project sponsor. During the Public Comment Period MetroPlan may receive updated project lists from its partners as they complete their respective capital improvement program budgeting cycles: the Arizona Department of Transportation, the City of Flagstaff, Coconino County, and Mountain Line. Any project list changes will be considered by the Technical Advisory Committee on April 24, 2024 and by the Board on June 6, 2024.



# Executive Board Tentative Approval Date June 6, 2024

Pending FHWA/FTA Approval

This report produced with financial assistance from the Arizona Department of Transportation, Federal Transit Administration and the Federal Highway Administration.

#### **Public Process Dates**

January 9, 2027 – Ad in Daily Sun and web posting: Call for Projects

January 24, 2024 – TAC reviews draft

March 7, 2024 - Board Release for Public Comment

March 12, 2024 - Ad and posting: Call for Comments

April 24, 2024 – TAC recommendation to Board for TIP adoption

June 6, 2024 – Executive Board adoption

**MetroPlan of Greater Flagstaff** 

3773 N Kaspar Dr Flagstaff, AZ 86004 928-266-1293 www.metroplanflg.org

## **Table of Contents**

## **Table of Contents**

Chapter I: Introduction	
Chapter II: MetroPlan Planning & Administration Funds	•••
Chapter III: Federal & State Discretionary Grant Projects	. 1
Chapter IV: Federal Transit Projects	. 1
Chapter V: Local Non-Federal Aid Projects	. 2
Chapter VI: ADOT Projects	. 2
Chapter VII: Local Agency Pavement Preservation Projects	. 3

2025 – 2029 Transportation Improvement Program



**Chapter I: Introduction** 



#### **General**

This Transportation Improvement Program (TIP) is a multi-year, multi-agency listing of transportation improvements for the MetroPlan area covering a period of five years, from 2025 through 2029.

The TIP represents the project selection document for federally funded projects in the MetroPlan region. Project priorities are indicated by the year the project is programmed. For federally funded projects, the year programmed as indicated in the TIP refers to the state fiscal year ending June 30. Last year's improvements are the Annual Listing of Projects. These are projects successfully obligated that year. They are shown on each table in a gray-shaded column.

- Chapter II includes projects on state highways identified by the Arizona Department of Transportation (ADOT) that are recommended for consideration and funding by the Arizona State Transportation Board. These projects are taken from the ADOT's tentative five-year plan. Chapter II also lists one project

   the Lone Tree Traffic Interchange – which does not appear on ADOT's 5-year plan but is proposed by MetroPlan.
- Chapter III covers projects that receive funding through the federal Surface Transportation Block Grant (STBG) program. In this region, a majority of STBG funds are programmed to support general administration and planning for MetroPlan, as detailed in the Unified Planning Work Program. Occasional minigrants for small projects will be awarded and amended to the TIP.

- Chapter IV lists projects on the federal-aid system routes that are locally funded and administered by either the City of Flagstaff or Coconino County.
- Chapter V provides an accounting of planned transit projects in the region. All of these projects are proposed by Mountain Line, also known as the Northern Arizona Intergovernmental Public Transportation Authority (NAIPTA).
- Chapter VI includes safety-related projects funded via the federal Highway Safety Improvement Program.
- Chapter VII includes pavement preservation projects on federalaid system routes for ADOT, Coconino County, and the City of Flagstaff.

Each of the projects proposed for implementation in this TIP are consistent with the <u>FMPO (now MetroPlan) Regional Transportation Plan</u>, which was adopted on June 1, 2023.

#### **Geographic Area**

Figure 1 on the following page illustrates the MetroPlan boundary. The area covers 525 square miles and stretches south to the unincorporated communities of Kachina Village and Mountainaire, north to the San Francisco Peaks, east to the unincorporated community of Winona, and west to the unincorporated community of Bellemont.

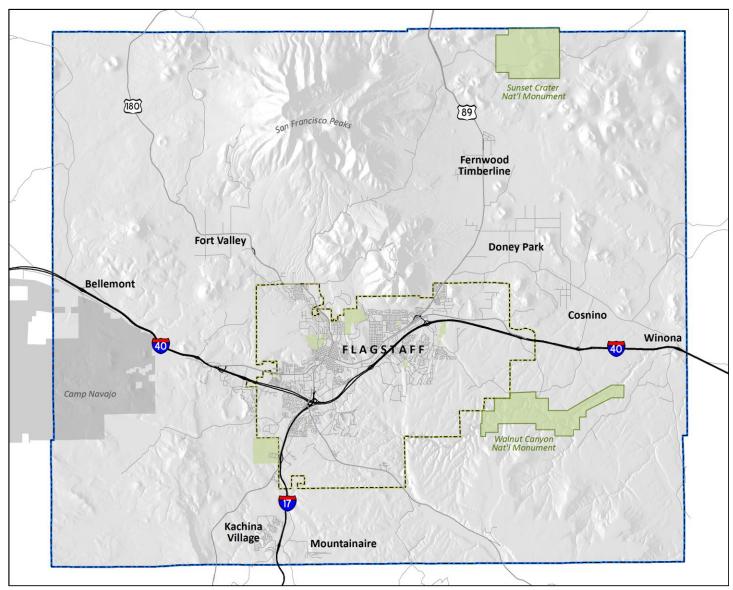


Figure 1. MetroPlan Boundaries

#### **Statutory Requirements**

Under federal guidelines, the TIP is a staged, four or five-year program of transportation projects that is consistent with and implements the MetroPlan Regional Transportation Plan. The TIP must be prepared in such detail as to identify projects (or groupings of projects of similar types), to assign these projects to appropriate staging periods, and to identify costs and funding sources. Further, it must be revised at least every four years and be endorsed by MetroPlan.

The purpose of the TIP is to synthesize the short-range plans and programs of all local agencies to ensure coordination, to schedule projects of area-wide significance, which are recommended in the Regional Transportation Plan, and to provide systems level overview of the proposed improvements for the entire area. Further, the TIP is a central program management tool for structuring metropolitan transportation programs and reflects the integrated nature of the regional transportation system.

The TIP must be approved by the MetroPlan Executive Board and the Governor of Arizona or his/her designee. Following such approvals, the TIP shall be included in the Statewide Transportation Improvement Program (STIP) prepared by the Arizona Department of Transportation.

MetroPlan's TIP is a product of the regional transportation planning process that is carried on cooperatively by MetroPlan with the City of Flagstaff, Coconino County, Mountain Line Transit and ADOT. Working together, these agencies plan and sponsor projects that carry out the policies and recommendations of the regional plan. This process is detailed in Figure 2.

The public input process consists of a "Call for Projects" and a public comment period. Meetings at which the Technical Advisory Committee and Executive Board review drafts, recommend adoption and adopt the program are open to the public. Projects submitted by the public would be compared against the fiscally constrained budget and other projects in the program for priority and scored against the criteria contained in our TIP prioritization process (available upon request). Comments received by the public will be presented to the Technical Advisory Committee and Executive Board, addressed in the meeting minutes, and appropriate changes, if any, to the program or process will be made.

The Transportation Improvement Program (TIP) includes Mountain Line Transit (aka Northern Arizona Intergovernmental Public Transportation Authority) final program of projects for Sections 5307 and 5339 funding under the Federal Transit Administration, unless amended. Public notice for the TIP also satisfies FTA public notice requirements for the final program of projects

#### **TIP Prioritization Process**

The TIP prioritization process is described in the <u>Regional Transportation Plan: Blueprint 2040</u>. In overview, the process establishes a scoring system for broad modal and safety categories. Criteria and their respective potential scores within each category are related to the RTP goals and objectives.

#### **Fiscal Constraint Analyses**

The MetroPlan FY 2025-2029 TIP is fiscally constrained. There are several aspects of fiscal constraint applied to this year's TIP.

#### **Cost estimation**

Cost estimates have been reviewed by the sponsoring agencies and updated in the document.

#### Inflation

MetroPlan applies a 2.5% inflation per year out to year-of-expenditure.

#### **Funding Estimates**

Surface Transportation Block Grant Program (STBG): FMPO uses current ADOT ledger estimates. Final suballocations stemming from the BIL are pending.

*Transit Funding (5307):* These funds assume current year allocations and a 2% per year increase.

Transit Funding (local taxation): In 2016, City of Flagstaff voters approved the consolidation and extension to 2030 of several initiatives passed in 2008. These include support for existing service, purchase of hybrid buses, expansion of service into new neighborhoods, and increase of frequency on existing routes. Delivery of these services has been adapted to correspond with projected revenues.

Local Projects (local taxation): In 2018, voters approved an extension of the road and pedestrian bicycle taxes in a combined tax (Proposition 419) and approved Proposition 420, which will fund the Lone Tree Railroad Overpass. As revenue projections change over time, the City has made necessary adjustments to its capital program.

In 2014, the City and County passed local sales tax measures of 0.30% and 0.33% respectively to pay for road repair. The County tax also supports operations.

Highway User Revenue Funds (HURF): These funds are predominantly used by the City and County for maintenance operations. They will occasionally be used as match against federal projects.

HURF and locally dedicated funding for roads and streets maintenance help assure funds for capital projects programmed or identified in the TIP will not be shifted to general maintenance.

#### **Federal Performance Targets**

Moving Ahead for Progress in the 21<sup>st</sup> Century (MAP-21) identified the following national transportation system goal areas:

- Safety,
- Infrastructure Conditions,
- Congestion Reduction,
- System Reliability,
- Freight Movement & Economic Vitality, and
- Environmental Sustainability.

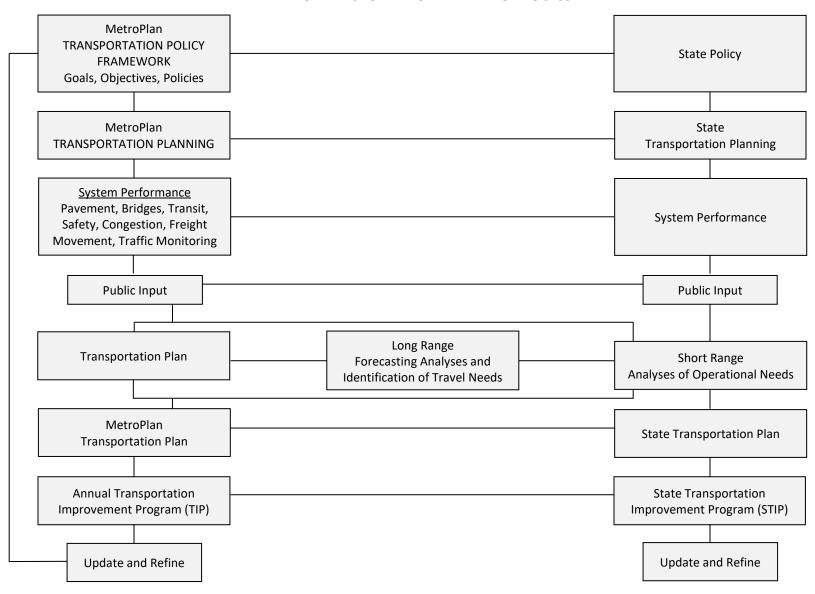
Per federal requirement the State of Arizona has adopted targets for these measures. MetroPlan adopted all the state measures except for transit. Transit goals were set in cooperation with Mountain Line Transit.

The projects in the MetroPlan TIP collectively address these goals and targets. ADOT, the City and County will invest more than millions of dollars in system preservation including many bridge rehabilitation and replacement projects. Mountain Line set its own

transit asset management goals and documents the investments to keep it on target. The City and ADOT have HSIP projects to address known safety concerns and the City's larger corridor improvement projects like Lone Tree Road, Butler Avenue and Fourth Street will address safety issues in their respective designs. Those same corridor projects are building capacity, resiliency and redundancy into the arterial network that will make the system more reliable. Congestion and reliability on the National Highway System in the region is not a concern with two exceptions regarding freight: US 89 movement to I-40 in front of the Flagstaff Mall and at the I-17/I-40 system interchange. The TIP does not address these.

The Flagstaff region is in attainment, so is not modeling or monitoring air quality directly. However, the City of Flagstaff adopted a Carbon Neutrality Plan and *Stride Forward*, MetroPlan's most recent regional transportation plan, focused on carbon reduction as evidence of our regional commitment to addressing climate change. So, MetroPlan member agencies are investing heavily in bicycle, pedestrian and transit which local research shows positively contribute to economic vitality and environmental sustainability.

#### FMPO TRANSPORTATION PLANNING PROCESS



2025 – 2029 Transportation Improvement Program



# Chapter II: MetroPlan Planning & Administration Funds



pdated: 0	2-26-2024													
Sponsor	MP Proj ID	ADOT Proj ID	Project name - location - description Functional class - Type/Phase Length - Lanes Before - Lanes After	Fund Source	Project cost	Federal Share Only FY 2024	FY 2025	FY 2026	FY 2027	FY 2028	Illustrative FY 2029	Local Required Match (FY24 excluded)	Local Additional Match (FY24 excluded)	Total Al Fund 2025-2028
FMPO	_	100120	General administration and planning	STBG	\$484,163	\$456,566						\$27,597		n/
	MPU-25-01		See Unified Planning Work Program		\$484,163		\$456,566					\$27,597		\$484,163
	MPU-26-01				\$484,163			\$456,566				\$27,597		\$484,163
	MPU-27-01				\$484,163				\$456,566			\$27,597		\$484,163
	MPU-28-01				\$484,163					\$456,566		\$27,597		\$484,163
	MPU-29-01				\$484,163						\$456,566	\$27,597		\$484,163
FMPO			General administration and planning	PL	\$166,077	\$156,611						\$9,466		n/a
	MPU-25-02		See Unified Planning Work Program		\$166,077		\$156,611					\$9,466		\$166,077
	MPU-26-02				\$166,077			\$156,611				\$9,466		\$166,077
	MPU-27-02				\$166,077				\$156,611			\$9,466		\$166,077
	MPU-28-02				\$166,077					\$156,611		\$9,466		\$166,077
	MPU-29-02				\$166,077						\$156,611	\$9,466		\$166,077
FMPO			General administration and planning	SPR	\$125,000	\$125,000								n/a
	MPU-25-03		See Unified Planning Work Program		\$156,250		\$125,000					\$31,250		\$156,250
	MPU-26-03				\$156,250			\$125,000				\$31,250		\$156,250
	MPU-27-03				\$156,250				\$125,000			\$31,250		\$156,250
	MPU-28-03				\$156,250					\$125,000		\$31,250		\$156,250
	MPU-29-03				\$156,250						\$125,000	\$31,250		\$156,250
FMPO			General administration and planning	CRP	\$212,770	\$170,216						\$42,554		n/a
	MPU-25-04		See Unified Planning Work Program		\$212,770		\$170,216					\$42,554		\$212,770
	MPU-26-04				\$212,770			\$170,216				\$42,554		\$212,770
	MPU-27-04				\$212,770				\$170,216			\$42,554		\$212,770
	MPU-28-04				\$212,770					\$170,216		\$42,554		\$212,770
	MPU-29-04				\$212,770						\$170,216	\$42,554		\$212,770
OTALS					\$6,084,314	\$908,393	\$908,393	\$908,393	\$908,393	\$908,393	\$908,393	\$633,956	\$0	\$5,096,304

#### **Support for Regional Transportation Plan Goals and Performance Measures**

Planning and administration funds are programmed through the Unified Planning & Work Program. Planning projects and activities are vetted by the Technical Advisory Committee and Executive Board and are aligned directly with the Regional Transportation Plan or subsidiary plans like the Regional Transportation Safety Plan.

MetroPlan routinely adopts state performance measures with the exception of transit which are developed by Mountain Line and adopted by MetroPlan.

2025 – 2029 Transportation Improvement Program

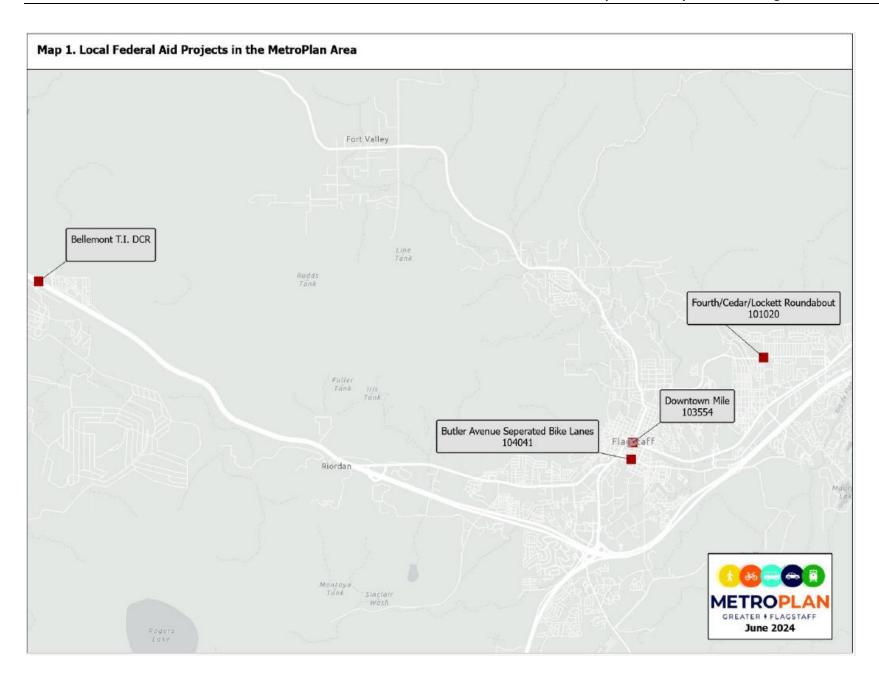


**Chapter III:** Federal & State Discretionary Grant Projects



opuuteu. oz	2-26-2024													
Sponsor	MP Proj ID	ADOT Proj ID	Project name - location - description Functional class - Type/Phase Length - Lanes Before - Lanes After	Fund Source	Project cost	Federal Share Only FY 2024	FY 2025	FY 2026	FY 2027	FY 2028	Illustrative FY 2029	Local Required Match (FY24 excluded)	Local Additional Match (FY24 excluded)	Total Ali Funds 2025-2028
City of		103554	Downtown Mile	INFRA	\$58,460,000							\$26,000,000		\$(
Flagstaff			Florence/Walnut to Ponderosa Parkway Construct integrated rail, flood, transit, highway, transit and ped/bike design Urban Principal Arterial   All 0.75   4   4		, , , , , , , , , , , , , , , , , , , ,									*
City of		100124	Lone Tree Corridor	CDS	\$8,000,000						\$8,000,000	n/a		\$0
Flagstaff			Zuni Drive to J.W. Powell Boulevard Improve intersections, widen roadway Congressionally Directed Spending   All 0.5   2   4											
Coconino		104002	US 89 Flood Control PROTECT Project	PROTECT	\$24,000,000						\$20,000,000	\$4,000,000		\$0
County			MP 410 to MP420 Drainage improvements Principal arterial   All varies   4   4											
COF	MFP-25-14XXX	(	Butler Avenue Separated Bike Lanes	TAP	\$416,642	\$ 392,893								\$ 0
			Ponderosa Parkway to Milton Road Install raised bike lanes and protected intersections											
MP	MPP-24-10	TBD	MetroPlan Safe Routes To School Plan & Program Regional Safe routes plans for regional schools and	TAP	\$1,100,000	\$ 1,037,300								\$ 0
			Safe Routes Program N/A											
Coconino	MCH-24-01	TBD	Bellemont area I-40 Design Concept	AZSmart	\$600,000	\$600,000			s, a			n/a		\$600,000
			I-40 at Transwestern Interstate/Collector Interchange   Study 1   2   2	725	ψοσομού	<b>\$</b> 333,333						.,,2		ÇOGO,GOG
COF	MFH-25-13	101020	Fourth/Cedar/Lockett Roundabout	HSIP	\$ 5,205,370	\$ 5,205,370						\$ 1,385,969		\$ 0
			Fourth St/Cedar Ave/Lockett Rd Reconstruct intersection as roundabout Urban collector   All 0.5   2   2											\$ 0
Coconino			Sidewalks - Skeet Dr: Silver Saddle to Neptune and Neptune Dr: Skeet to Lunar Rural collectors : Construction 1.5   2   2						c					

 $Phase\ Codes:\ a=ADOT\ administration\ fee;\ s=study;\ d=design;\ r=right-of-way;\ c=construction;\ u=utilities$ 



#### **Support of Regional Transportation Plan Goals and Performance Measures**

#### **Downtown Mile (INFRA grant)**

The Downtown Mile project is a multimodal, interagency project involving ADOT, the City of Flagstaff, BNSF Railroad, Mountain Line, and the US Army Corps of Engineers. It addresses safety by incorporating railroad and highway pedestrian underpasses, state of good repair by replacing a functionally obsolete bridge, greenhouse gas emissions and air quality by accommodating pedestrians and bicycles and connecting them to transit. The project contributes greatly to the mobility, connectivity and accessibility of the Downtown Activity Center.

#### **Butler Avenue Separated Bike Lanes (SS4A)**

This project addresses known safety issues on Butler Avenue by separating bicycle movement horizontally and vertically from vehicular traffic. It advances mode shift goals by making bicycling more comfortable for average users. This project contributes to the functionality of the Downtown and NAU Activity Centers.

#### MetroPlan Safe Routes to School (SS4A)

This addresses a specific safety concern: Getting school children to school. It will also contribute to mode shift and congestion if we can reduce the amount of pickup/drop off activity at schools across the region.

#### Bellemont area I-40 Design Concept (AZ Smart Fund)

This design concept report examines access to the Bellemont rural activity center.

## Fourth/Cedar/Lockett Roundabout (Highway Safety Improvement Program)

This project addresses a known safety issue.

2025 – 2029 Transportation Improvement Program



# **Chapter IV: Federal Transit Projects**



Table 3. Feder	ral Transit Proj	ects in the FMP	O Region											
Updated: 02	2-26-2024													
Sponsor	MP Proj ID	ADOT Proj ID	Project name - location - description Type/Phase	Fund Source	Project cost	Federal Share Only FY 2024	FY 2025	FY 2026	FY 2027	FY 2028	Illustrative FY 2029	Local Required Match (FY24 excluded)	Local Additional Match (FY24 excluded)	Total Ali Funds
Mountain Line	MMT-24-11	100135	Operating Assistance, including Project Management Operations/Preserve	5307, including STIC	\$70,019,973	\$5,568,177	\$5,927,825	\$6,044,076	\$6,162,651	\$6,283,598	\$6,283,598	\$24,418,150		\$60,688,074
Mountain Line	MMT-24-12	100137	Passenger Shelters, Signs, and Poles Operations/Preserve	5307, STBG State Flex	\$914,733	\$135,000	\$ 150,000	\$ 165,000	\$ 180,000	\$ 210,000	\$ 210,000	\$1,762,500		
Mountain Line	MMT-24-13	102356	Preventative Maintenance Operations/Preserve	STBG Local	\$2,795,289	\$459,875	\$ 473,671	\$ 487,881	\$ 502,518	\$ 517,594	\$ 517,594	\$4,954,160		
Mountain Line	MMT-24-14	101540	Downtown Connection Ctr Construction/Expansion	5339 5337/	\$45,343,000	\$36,274,400						\$9,068,600		\$59,735,600
	MMT-24-14	101540	Downtown Connection Ctr Construction/Expansion Downtown Connection Ctr - Solar Admin	5337 /	\$13,992,600	\$11,194,000						\$2,798,600		
	MMT-24-14	101540	Bldg Construction/Expansion	5339	\$400,000	\$320,000						\$80,000		
Mountain Line	MMT-24-15	TBD	IT - Security and Technology Upgrades Procurement/Modernization	5337 / 5339	\$1,224,096	\$979,277						\$244,819		\$979,277
Mountain Line	MMT-24-16	101541	Replacement Buses Procurement/Preservation	5337 / 5339	\$8,793,062	\$7,034,450						\$1,758,612		\$7,034,450
Mountain Line	MMT-24-17	104046	Operations Support Vehicles Operations/Preserve	5337 / 5339	\$300,000	\$240,000						\$60,000		\$240,000
Mountain Line	MMT-24-18	103464 101536	Phase 1 Campus Bus Storage: CDL Test Course and training materials Operations/Preserve	5337 / 5339	\$4,375,581	\$3,500,465						\$875,116		\$7,613,081
	MMT-24-18	103464 101536	Phase 1 Campus Bus Storage: CDL Test Course and training materials Operations/Preserve	Appropria tion	\$3,237,500	\$2,590,000						\$647,500		
Mountain Line	MMT-24-19	101532??	Kaspar Electrficaton Infastructure Operations/Modernization	5339	\$1,615,148	\$1,292,118						\$323,030		\$1,292,118
Mountain Line	MMT-24-20		Maintenance Facility Design Design/Expansion	5337 / 5339	\$2,000,000	\$1,600,000						\$400,000		\$22,447,500
Mountain Line	MMT-24-20		Kaspar Maintenance Facility Construction/Expansion	5339	\$20,447,500	\$16,358,000						\$4,089,500		

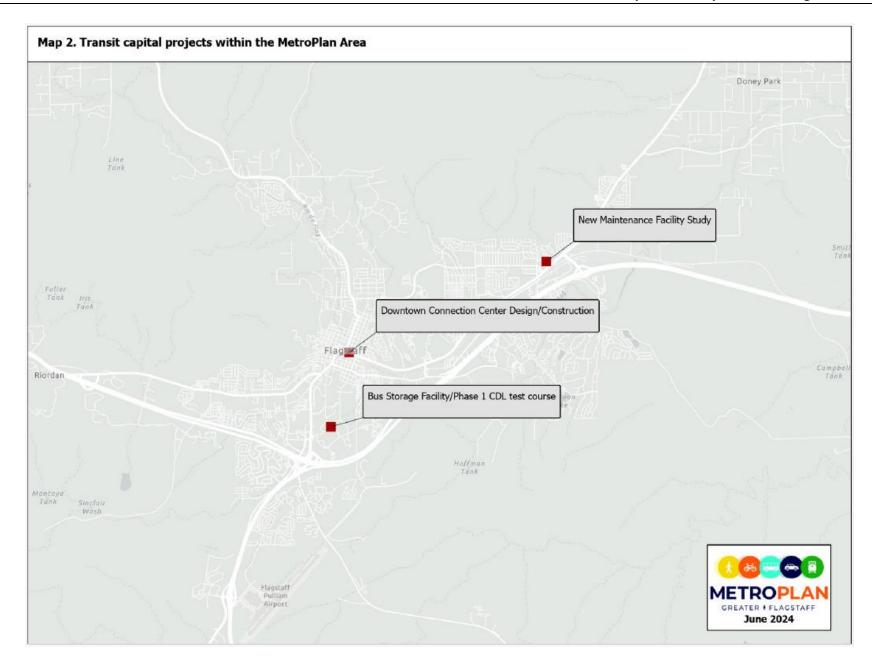
						TRANSIT	UNFUNDED PR	OJECTS				
Mountain Line	Support Vehicles	unfunded	\$300,000						\$240,000	\$60,000		
Mountain Line	Transit Technologies	unfunded	\$700,000						\$560,000	\$140,000		
Mountain Line	Bus Training Simulator	unfunded	\$380,000						\$304,000	\$76,000		
Mountain Line	Plans and Planning, non-operations (TOD, Corridor, Mobility/OnDemand Studies)	unfunded	\$900,000						\$720,000	\$180,000		
Mountain Line	Replacement Paratransit Vehicles	unfunded	\$1,100,000						\$880,000	\$220,000		
Mountain Line	Acquisition of Property for Mountain Line Expansion	unfunded	\$2,500,000						\$2,000,000	\$500,000		
Mountain Line	Park n Ride Transit Center	unfunded	\$3,000,000						\$2,400,000	\$600,000		
Mountain Line	General Route - Fleet Expansion	unfunded	\$5,000,000						\$4,000,000	\$1,000,000		
Mountain Line	General Route Infrastructure Improvements	unfunded	\$6,400,000						\$5,120,000	\$1,280,000		
Mountain Line	NAU Partnerships	unfunded	\$7,000,000						\$5,600,000	\$1,400,000		
Mountain Line	Low-No Emission Infrastructure	unfunded	\$10,000,000						\$8,000,000	\$2,000,000		
Mountain Line	New Bus Way - Various Locations	unfunded	\$10,000,000						\$8,000,000	\$2,000,000		
Mountain Line	Kaspar Bus Storage	unfunded	\$32,000,000						\$25,600,000	\$6,400,000		
Mountain Line	Replacement Buses	unfunded	\$12,000,000						\$9,600,000	\$2,400,000		
Mountain Line	First Last Mile Infrastructure (capital)	unfunded	\$13,100,000						\$10,480,000	\$2,620,000		
TOTAL ALL CATEGORIES			\$279,838,482	\$87,545,762	\$6,551,496	\$6,696,957	\$6,845,169	\$7,011,192	\$90,515,192	\$72,356,587	\$0	\$160,030,100

Fiscal Year is local fiscal year of July 1 thru June 30 to express year of obligation.

 $<sup>**</sup>Local\ Match increases\ by\ an\ average\ of\ 2\%\ annually.\ Local\ match\ is\ combination\ of\ City\ taxes,\ NAU\ and\ other\ partner\ funds.$ 

Updated: 0			ojects within the FMPO area											
Agency	MP Proj ID	ADOT Proj ID	Project name - location - description Type/Phase	Fund Source	Project Cost	Federal Share Only FY 2024	FY 2025	FY 2026	FY 2027	FY 2028	Illustrative FY 2029	Local Required Match (FY24 excluded)	Local Additional Match (FY24 excluded)	Total All Funa 2025-202
Civic Service Institute - NAU	MUT-23-02		Senior Companion Program - Door-to-door Operating	5310	\$23,433	\$ 11,717						\$ 11,716		
Hozhoni Foundation, Inc.	MOT-23-05		Vehice Replacement -9 passenger cutaway w/lift Capital	5310	\$124,752	\$ 99,802						\$ 24,950		
Quality Connections	MOT-23-09		Vehice Replacement - maxivan with lift Capital	5310	\$91,858	\$ 73,486						\$ 18,372		
NAIPTA	MMT-23-06		Mobility management - Year 2 Mobility Management	5310	\$129,273	\$ 103,418						\$ 25,855		
NAIPTA	MMT-23-07		ADA Plus - Year 1 Operating	5310	\$210,000	\$ 105,000						\$ 105,000		
NAIPTA	MMT-23-08		Taxi voucher program - Year 1 Operating	5310	\$124,000	\$ 62,000						\$ 62,000		
Hope Lives	MOT-23-03		Full size SUV Capital	5310	\$54,381	\$ 43,505						\$ 10,876		
Hope Lives	MOT-23-04		11 passenger Maxivan Capital	5310	\$91,858	\$ 73,846						\$ 18,012		
TOTALS	·		·		\$ 849,555	\$ 572,774						\$ 276,781	-	

Table 3b.	FTA Section 5311 to	ransit projects within the FMPO area										
Updated:	: 02-26-2024											
		Project name - location - description	Fund									
Agency		Type/Phase	Source	Project Cost	FY 2024	FY 2025	FY 2026	FY 2027	FY 2028	FY 2029	Local cost	Total cos
NAIPTA	MMT-22-01	Administration	5311	\$28,598	\$ 22,878						\$ 5,720	
IVAII IA	IVIIVIT ZZ OI	Administration	3311	720,550	Ş 22,070						ŷ 3,7 <u>2</u> 0	
NAIPTA	MMT-2202	Vanpool Service Contract Year 2	5311	\$76,800	\$ 69,120						\$ 7,680	
INAIFIA	IVIIVI1=2202	Operating	3311	\$70,800	\$ 05,120						\$ 7,080	
TOTALS				\$ 105,398	\$ 91,998						\$ 13,400	



#### **Support of Regional Transportation Plan Goals and Performance Measures**

The Regional Transportation Plan seeks to implement the land use policies of the City-County Regional Plan. That plan includes a variety of goals and policies to promote a high-quality and convenient transit system examples of which include:

- Policy E.1.5. Promote and encourage the expansion and use of energy-efficient modes of transportation: Public transportation
- Goal LU.12. Accommodate pedestrians, bicyclists, transit riders, and private cars to supplement downtown's status as the bestserved and most accessible location in the region.
- Policy LU.12.8. Provide for strong connections from the Flagstaff Medical Campus to the Northern Arizona University campus via pedestrian paths, bicycle connections, streets, and transit service.
- Policy LU.13.2. Consider public transit connections in suburban development.
- Policy LU.15.4. Accommodate safe and convenient walking, biking, and transit facilities in existing and proposed employment centers.
- Policy NH.1.4. Foster points of activities, services, increased densities, and transit connections in urban and suburban neighborhoods.
- Policy NH.4.6. Consider and integrate public transportation when possible in planning housing developments, to help reduce a household's transportation costs and minimize impact on the community's roads and transportation system.

Capital projects including a downtown connection center, CDL training course, bus storage, and bus replacement will enhance operations and state of good repair, contribute to safe operations and assist Mountain Line continue to meet its performance goals.

The operations and capital expenditures identified in this Transportation Improvement Program are consistent with Mountain Line's most recently adopted 5-year Transit Plan, *Flagstaff in Motion*. They support a transit system that provides effective geographic coverage of the region and existing and planned concentrations of residents and their places of employment.

	MetroPlan Transportation Improvement Program FY 2025-2029
This was a left intentionally blank	
This page left intentionally blank	

2025 – 2029 Transportation Improvement Program

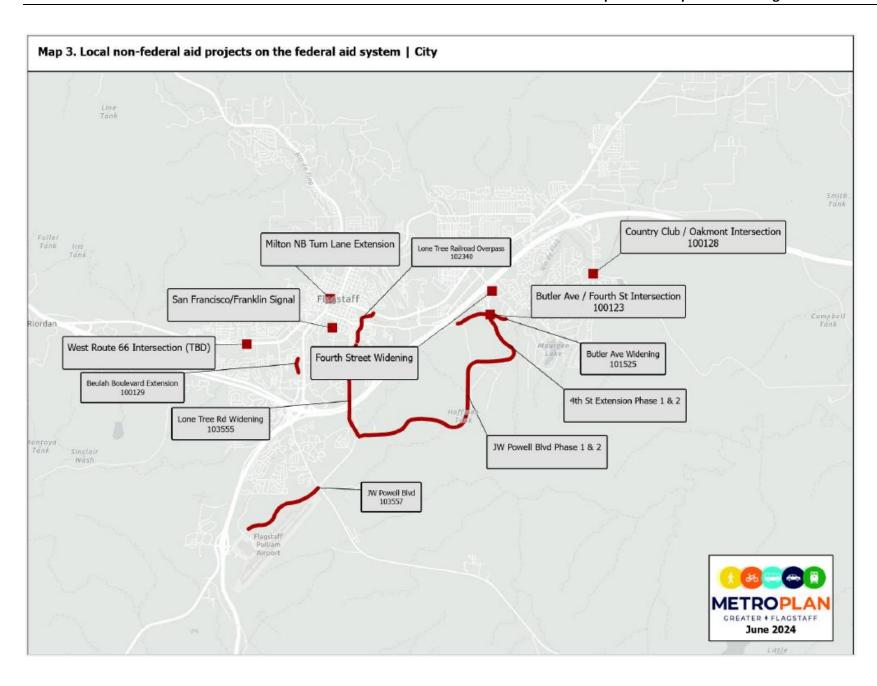


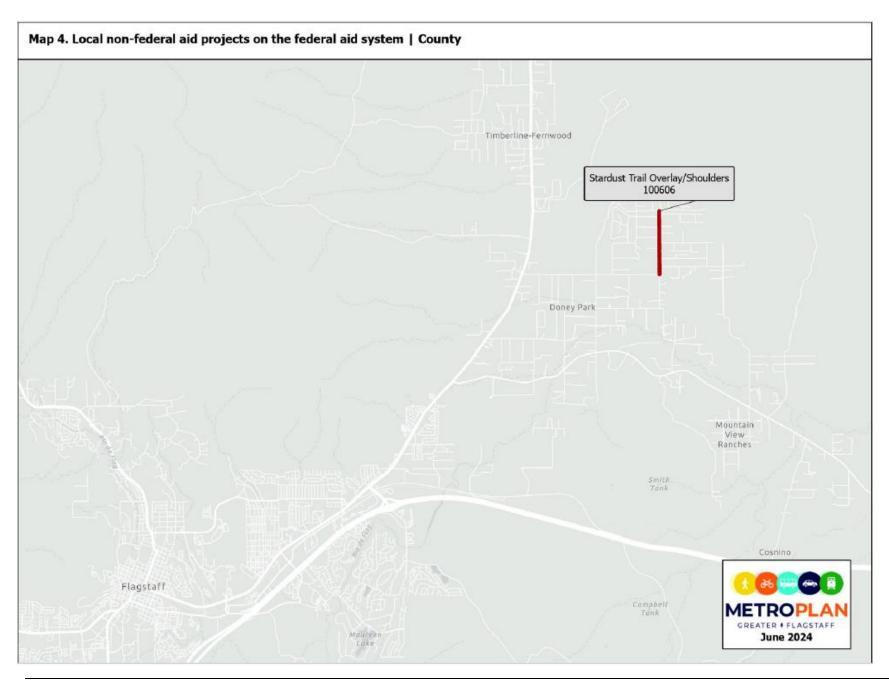
# **Chapter V: Local Non-Federal Aid Projects**



Ipdated: 0	2-26-2024							LO	CAL FUNDS ONL	Υ				
Sponsor	MP Proj ID	ADOT Proj ID	Project name - location - description Functional class - Type/Phase Length - Lanes Before - Lanes After	Fund Source	Project cost	FY 2024	FY 2025	FY 2026	FY 2027	FY 2028	Illustrative FY 2029	Local Required Match (FY24 excluded)	Local Additional Match (FY24 excluded)	Total All Fund 2025-202
COF	MFH-25-01	102340	Lone Tree Railroad Overpass Franklin Ave to Route 66 Construct new road and railroad overpass Urban minor arterial   All .5   0   4	420			\$37,184,000 c		\$84,000 c	112020	112023	n/a	cxcraucuy	\$67,552,00
COF	MFH-25-02		Fourth Street Extension Ph I & II Whetstone Dr to Harold Ranch Rd??? New road construction Urban minor arterial   All .75   0   2	419	\$ 21,766,000	\$500,000 d	\$10,000,000 dc					n/a		\$21,266,00
COF	MFH-25-03		John Wesley Powell Blvd - Ph I & II Pine Canyon to Harold Ranch Rd??? New road construction Urban minor arterial   All 1.72   0   2	419	\$ 23,326,432	\$636,057 d	\$10,000,000 c					n/a		\$22,690,3
COF	MFH-25-04	103557	John Wesley Powell Blvd - Airport Lake Mary Road to Pulliam Drive New road construction Urban minor arterial   All 1.35   0   2	419	\$0							n/a		:
COF	MFH-25-05	103555	Lone Tree Road Widening Pine Knoll Dr to J.W. Powell Blvd Road widening Urban minor arterial   All 1.02   2   4	419	\$ 30,000,000							n/a		Ş
COF	MFH-25-06	101523	Lone Tree Road Widening Butler Ave to Pine Knoll Dr Road widening Urban minor arterial   All .73   2   4	419	n/a	\$26,325			\$5,078,000	\$8,108,000		n/a		\$13,186,00
COF	MFH-25-07	101525	Butler Avenue Widening Herold Ranch Rd to Sinagua Heights Dr ??? Road widening Urban minor arterial   All .84   2   4	419	\$ 15,473,573	\$2,087,231 c	\$10,000,000 c	\$3,386,342 c				n/a		\$13,386,34

pdated: 0.	2-26-2024							LO	CAL FUNDS ONL	Y				
			Project name - location - description Functional class - Type/Phase	Fund							Illustrative	Local Required Match (FY24	Local Additional Match (FY24	Total All Fun
Sponsor	MP Proj ID	ADOT Proj ID	Length - Lanes Before - Lanes After	Source	Project cost	FY 2024	FY 2025	FY 2026	FY 2027	FY 2028	FY 2029	excluded)	excluded)	2025-202
COF	MFH-25-08	101527	Pedestrian-Bicycle-FUTS Projects Various Design and construct new facilities Expenditures are annual averages n/a   n/a   n/a	419	\$ 5,880,000	\$1,470,000 c	\$1,470,000 c	\$1,470,000 c	\$1,470,000			n/a		\$4,410,0
COF	MFH-25-09	102347???	West Route 66 Intersection??? (struck intersection)  Reconstructed Intersection to be determined  Urban minor arterial   All	419	\$ 2,700,000	d,c	\$1,350,000	c	\$1,350,000			n/a		\$2,700,00
COF	MFH-25-10	100128	Country Club / Oakmont Intersection Country Club Dr and Oakmont Dr Intersection reconstruction Urban collector   All .5   2   2	419	\$ 1,215,000	\$115,000 c	\$500,000 c	\$600,000				n/a		\$1,100,00
COF	MFH-25-11	103559	San Francisco - Franklin Signal San Francisco - Franklin Install new signal Urban collector   All .1   2   2	419	\$ 400,000		\$400,000					n/a		\$400,00
COF	MFH-25-12	100129	Beulah Boulevard Extension/University Dr Forest Meadows St to Yale St Construct new street & intersection Urban collector   All .4   0   4	Trans	\$ 18,639,900	\$10,800,000	\$7,839,900					n/a		\$7,839,90
СС	MCH-25-1		Townsend-Winona Road US 89 to Koch Field Auxiliary lane and widen shoulders Urban collector   All 2.43   2   2	CC	\$ 250,000						\$250,000 d	n/a		\$250,00
СС	MCH-25-2	100606	Stardust Lane Overlay/Shoulders Silver Saddle Rd to McGee Rd Mill and overlay; add shoulders Collector 1.0   2   2	cc	\$ 1,900,000	\$1,900,000		dc				n/a		Ş
OTALS					\$219,667,064	\$48,098,772	\$78.743.900		\$7,982,000	\$8,108,000	\$250,000			\$154,780,6





#### **Support of Regional Plan Goals and Performance Measures**

#### Fourth Street Phase I&II and J.W. Powell Phase I&II

- Creates a connection between Lake Mary Road and Butler Avenue
- Offers alternative route to I-40
- Opens significant areas for needed residential development and will be built in partnership with the private sector.

#### **Lone Tree Road Widening**

- Widens Lone Tree Road from 2 to 4 lanes between Butler Avenue and Pine Knoll Drive
- Improves circulation for the entire central area
- Creates a potential alternative to Milton Road
- Promotes multimodal transportation options by adding missing bike lanes and sidewalks to the intersection
- Completes a planned FUTS along the west side of Lone Tree Road

#### **Butler Avenue Widening**

- Widens Butler Avenue from 2 to 4 lanes between Little America and Sinagua Heights
- Improves access to the Country Club area
- Provides transportation infrastructure support for development of Canyon del Rio
- Promotes multimodal transportation options by adding missing bike lanes and sidewalks along the street
- Completes planned FUTS trails along the street
- Reconstructs the intersection at Butler Ave and Fourth St
- Facilitates flow eliminating existing bottleneck
- The intersection will be raised by several feet to eliminate flooding and provide a separated grade crossing.

#### **Pedestrian-Bicycle-FUTS Projects**

- Funds a variety of multimodal projects, including missing sidewalks, missing bike lanes, pedestrian/bicycle crossings, and FUTS trails
- Promotes multi-modal transportation options by completing and enhancing networks for walking and biking

#### West Route 66 Intersection:

- Intersection reconstruction for a single intersection along West Route 66
- Which intersection will be determined in a subsequent planning study
- Facilitates traffic flow along a major street corridor in a rapidlydeveloping area of the city

#### **Country Club / Oakmont Intersection**

- Reconstruction of the intersection at Country Club Drive and Oakmont Drive
- Facilitates traffic flow by adding traffic signal, through and turn lanes to intersection
- Promotes multimodal transportation options by adding missing bike lanes and sidewalks to the intersection
- Completes missing segments of FUTS trail through the intersection

#### **Beulah Boulevard Extension**

- Extension of Beulah Boulevard from Forest Meadows to University Avenue; realignment of University Avenue to fourth leg of Route 66/University Drive intersection; construction of roundabout at Beulah/University intersection
- Provides an alternate route parallel to south Milton
- Connects an existing offset intersection

- Facilitates traffic flow through a variety of
- Promotes multimodal transportation options by adding missing bike lanes and sidewalks to the intersection
- Adds segments of FUTS trail along Beulah and University

#### **Stardust Lane Overlay/Shoulders**

- Adds shoulders, mill and overlay on Kachina Trail from Ancient Trail to Kona Trail
- Promotes multimodal transportation by providing space on the new shoulder of the roadway for pedestrian and bicyclists
- Keeps the region's transportation infrastructure in a state of good repair

**2025 - 2029 Transportation Improvement Program** 

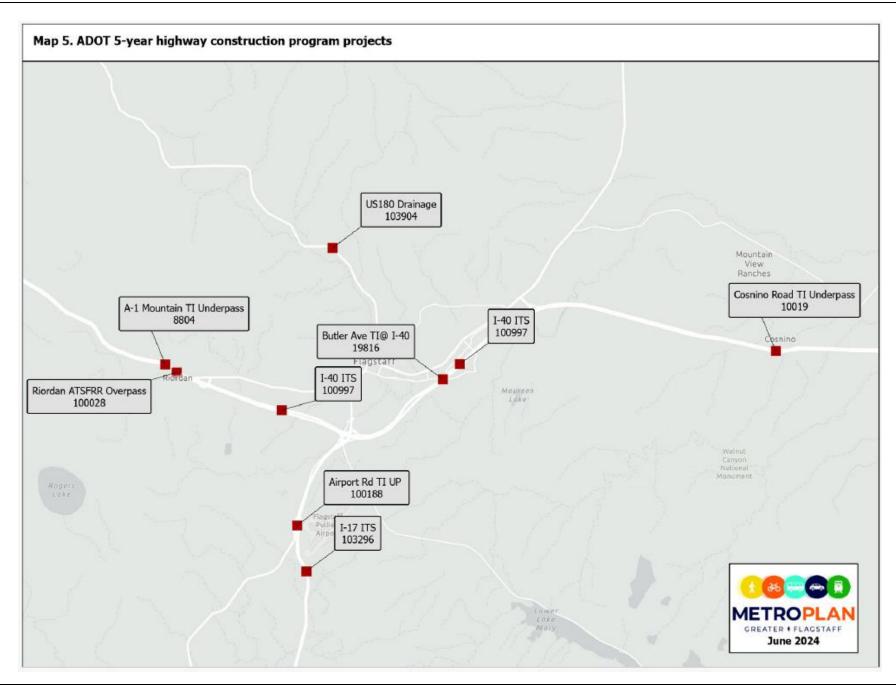


**Chapter VI: ADOT Projects** 



pdated: 0	2-26-2024													
Sponsor	MP Proj ID	ADOT Proj ID	Project name - location - description Functional class - Type/Phase Length - Lanes Before - Lanes After	Fund Source	Project cost	Federal Share Only FY 2024	FY 2025	FY 2026	FY 2027	FY 2028	Illustrative FY 2029	State Required Match (FY24 excluded)	State Additional Match (FY24 excluded)	Total All Fund 2025-202
ADOT	n/a n/a	100188	Airport Road TI UP 1-17 MP 337.3 to MP 338.3 Bridge replacement Interstate / Minor arterial   Bridge   All 1   4   4	NHPP		\$10,943,440							,	\$
ADOT	n/a	100997	I-40 Intelligent Transportation Systems Transwestern -I-17/I-40 TI Variable Speed Limit Signs and Supporting ITS Infrastructure Interstate   ITS   All Varies   4   4	HSIP	\$3,665,000	\$2,830,200								\$
ADOT	n/a	103296	I-17 Intelligent Transportation Systems Sunset Point - I-17/I-40 TI Interstate   ITS   All 90   varies   varies	NHPP	\$ 4,275,000	\$4,033,035								\$
ADOT	n/a	103298	I-40 Intelligent Transportation Systems I-17 to Country Club Install Conduit, 288 Strand Fiber, DMS, and CCTV Devices Interstate   ITS   All 6   4   4	NHPP	\$4,340,001		\$3,811,336					\$228,665		\$ 4,040,00
ADOT	n/a	103709	Install LED Lighting Various locations Install LED lighting Varies   Modern   All Varies   Varies   Varies	CRP	\$ 2,637,000	\$2,074,600								\$
ADOT	n/a	103904	US 180 Drainage Improvements Schultz Creek between N Creekside Dr and N Quintana Dr Drainage Improvement Minor Arterial   Drainage   All 1   2   2	STBG	\$ 3,000,000	\$2,829,000								\$
ADOT	n/a	100199	Cosnino Road TI Underpass 1-40 at Cosnino Rd Bridge rehabilitation Interstate/rural collector	NHPP	\$4,500,000			\$471,700			\$3,773,600	\$254,700		\$471,70
OTALS					\$36,551,876	\$22,710,275	\$3,811,336	\$471,700	\$0	\$0	\$3,773,600	\$483,365	\$0	\$4,511,7

Table 6. FM	PO proposed	l and unfund	ed projects on Arizona Department of	Transport	ation system									
Updated: 02	2-26-2024													
												State	State	
												Required	Additional	
			Project name - location - description		ı	Federal Share						Match	Match	
			Functional class - Type/Phase	Fund		Only					Illustrative	(FY24	(FY24	Total All Funds
Sponsor	MP Proj ID	ADOT Proj ID	Length - Lanes Before - Lanes After	Source	Project cost	FY 2024	FY 2025	FY 2026	FY 2027	7 FY 202	8 FY 2029	excluded)	excluded)	2025-2028
ADOT	MAH-25-01	100578	Lone Tree/I-40 Traffic Interchange	TBD	\$ 129,882,000		ILLUST	RATIVE PROJE	CT ONLY		\$ 129,882,000			\$ 0
			I-40 at MP196.5											
			New interchange											
			Interstate/Urban principal arterial   All											
			2   3   3						do					
TOTALS		•			***************************************	\$ -	\$ -	\$ -	\$ -	\$ -	#######################################	\$ -	\$ -	\$ -



MetroPlan concurs with the ADOT projects in the Statewide TIP. Projects listed are from the adopted 5-year construction program and include pavement preservation, bridge, safety, and other project types.

#### **Airport Road TI UP**

• Replacement of existing underpass structure

• Keeps the region's transportation infrastructure in a state of good repair

#### Lone Tree/I-40 Traffic Interchange

- This project is proposed by the FMPO. It is unfunded and is not included in the list of projects proposed by ADOT
- The interchange is an integral part of improving arterial network connectivity and spacing a deficiency described in the text of the plan.

2025 - 2029 Transportation Improvement Program



**Chapter VII:** Local Agency Pavement Preservation Projects



paatea. v.	2-26-2024													
Sponsor	MP Proj ID	ADOT Proj ID	Project name - location - description Functional class - Type/Phase Length - Lanes Before - Lanes After	Fund Source	Project cost	Federal Share Only FY 2024	FY2025	FY 2026	FY 2027	FY 2028	Illustrative FY 2029	Local Required Match (FY24 excluded)	Local Additional Match (FY24 excluded)	Total All Fun 2025-202
COF	MFH-25-15	104203	Overlay - Chip Seal	HURF	varies	\$2,100,000		\$2,100,000	\$2,100,000		\$2,100,000	n/a	excluded)	\$10,500,0
COI	Wii 11-23-13	104203	varies varies	Hoki	varies	\$2,100,000	\$2,100,000	\$2,100,000	\$2,100,000	\$2,100,000	\$2,100,000	117.8		\$10,300,0
COF	MFH-25-16	100155	Pavement Overlay varies varies varies	RRSS	varies	\$7,000,000 c		\$7,000,000 c	\$7,000,000 c	\$7,000,000	\$7,000,000	n/a		\$35,000,00
COF	MFH-25-17	103563	Pulliam Drive J.W. Powell to airport terminal Road reconstruction and utility replacement Urban collector   All 1   2   2	RRSS	\$1,500,000			\$1,500,000 c				n/a		\$1,500,00
СС	MCH-25-3		Copeland Lane Reconstruction Schultz Pass Rd - Larkspur Ln Deep Mill & Fill 2.5-3" Rural Collector   All 1.25   1   1	СС	\$2,021,420				\$114,420 d	\$1,907,000 c		n/a		\$2,021,4
СС	MCH-25-4		Mount Elden Lookout Rd Schultz Pass Rd - Larkspur Ln Deep Mill & Fill 2.5-3" Local   All 1   1   1	СС	\$1,600,000			\$1,600,000				n/a		\$1,600,00
СС	MCH-25-5		Canyon Loop Reconstruction Canyon Loop Full depth reconstruction Local   All 0.75   1   1	СС	\$1,750,000		\$1,750,000					n/a		\$1,750,00
СС	MCH-25-6	104085	Kachina Trail Kona Trail to Tolani Trail Overlay Local   Design 0.75   1   1	сс		\$35,250						n/a		\$35,25

#### **Pavement Preservation Projects Support for the Regional Plan**

Roadway operations and maintenance are handled individually by each agency and under their respective policies. The Regional Plan – and more particularly the FMPO Regional Transportation Plan – speak to the need for proper maintenance of our transportation systems.

ADOT's Northcentral District and Northern Arizona Region Traffic office is responsible for operations and maintenance of roads in the region on the state highway system, including Interstate 40, Interstate 17, US Highway 89, State Route 89A, Business 40, and US Highway 180. ADOT maintains Intergovernmental Agreements (IGA) with the City of Flagstaff for maintenance of street lights, sidewalks and FUTS trails.

The City of Flagstaff is responsible for all streets within City limits not on the state highway system, including a number of federal-aid eligible roads

Coconino County's boundaries extend well beyond the FMPO's 525-square mile area. Major roads within the FMPO region under the County's jurisdiction are Lake Mary Road, Townsend-Winona Road, Leupp Road, Silver Saddle Road, Koch Field Road, Stardust Trail, Campbell Avenue, Copeland Avenue, Kachina Village Boulevard, Mountainaire Road and many rural minor collectors.